# COUNTY OF OXFORD

#### BY-LAW NO. 6606-2024

**BEING** a By-law to repeal By-law No. 5854-2016 and to enact a new Bylaw to provide for the governance and control of County Forests and County Lands in the County of Oxford.

**WHEREAS** the County of Oxford owns and maintains County Forests and County Lands in the County of Oxford.

**AND WHEREAS** Section 9 of the *Municipal Act, 2001*, S.O. 2001, c.25, as amended, provides a municipality the capacity, rights, powers and privileges of a natural person for the purpose of exercising its authority under this or any other Act.

**AND WHEREAS,** Section 11(2) of the *Municipal Act, 2001*, S.O. 2001, c. 25, as amended, provides that a municipality may pass by-laws respecting the health, safety and well-being of persons as well as the protection of persons and property.

**AND WHEREAS,** Section 11(3) of the *Municipal Act, 2001*, S.O. 2001, c. 25, as amended, provides that a municipality may pass by-laws respecting matters within the sphere of jurisdiction of culture, parks, recreation and heritage.

**AND WHEREAS,** Sections 23.1, 23.2 and 23.3 of the *Municipal Act, 2001*, S.O. 2001, c. 25, as amended, provides that a municipality may delegate certain powers and duties.

**AND WHEREAS,** Sections 3, 4, 5 and 6 of the *Trespass to Property Act*, R.S.O. 1990, c. T.21, as amended, provides that the County of Oxford is authorized to prohibit entry to land occupied by the County of Oxford and to prohibit the carrying on of certain activities on such land and for these purposes give notice thereof.

**AND WHEREAS**, Oxford County Council deems it desirable to regulate the use of County Forests and County Lands in the County of Oxford.

**NOW THEREFORE**, the Council of the County of Oxford enacts as follows:

## **PART 1 - DEFINITIONS**

1.1 In this By-law:

"Biking" is cycling on a bicycle, tricycle, unicycle, or other similar vehicle propelled solely by muscle power and does not include a motor assisted cycle of any type.

"County" means the County of Oxford.

"County Forest" means land owned by the County and designated by the County as an Oxford County Forest or Oxford County Agreement Forest, as designated in Schedule "A" attached hereto.

"County Land" means lands and forests owned by the County and not designated an Oxford County Forest, as designated in Schedule "B" attached hereto.

"Control" includes care and custody.

"Council" means the Council of the County of Oxford.

"CSS" means Canadian Shooting Sports.

"Designated Trail" means the part of a County Forest or County Land that has been marked, posted or blazed for the purpose of a trail governed by a Use Agreement and on which a trail permit is required.

"Fireworks" means a pyrotechnic device producing quantities or effects of light, sound, or smoke by the combustion of explosive or flammable composition.

"Hiking Trail" means the part of a County Forest or County Land that has been marked, posted, or blazed for the purpose of hiking, cross country skiing or running by the public.

"Hunting" includes,

- a) lying in wait, searching for, being on the trail of, pursuing, chasing or shooting at wildlife, whether or not wildlife is killed, injured, captured or harassed, or
- b) capturing or harassing wildlife,

except that "hunting" does not include,

- a) trapping, or
- b) Iying in wait for, searching for, being on the trail of or pursuing wildlife for a purpose other than attempting to kill, injure, capture or harass it, unless the wildlife is killed, injured, captured or harassed as a result,

and "Hunt" and "Hunter" have corresponding meanings.

"Liquor" shall have the same meaning as defined in the *Liquor Licence Act*, R.S.O. 1990 c. L.19.

"Motorized Snow Vehicle" shall have the same meaning as defined in the *Motorized Snow Vehicles Act*, R.S.O. 1990, c. M.44.

"NFALI" means National Firearms Associations Liability Insurance.

"OFAH" means Ontario Federation of Anglers and Hunters. "OFATV" means the Ontario

Federation of All Terrain Vehicles Clubs. "OFTR" means the Ontario Federation of Trail

Riders.

"OFSC" means the Ontario Federation of Snowmobile Clubs.

"Officer" means a police officer, a municipal by-law enforcement officer, or other person appointed by Council to enforce this By-law.

"Off-Road Vehicle" shall have the same meaning as defined in the Off-Road Vehicles Act,

R.S.O. 1990, c. O.4.

"Organized Event" includes any event that takes place in a County Forest or County Land where person(s) are charged an entry fee or the event is advertised, but does not include organized hikes or nature walks.

"Refuse" includes, but is not limited to, paper wrappers, food containers, discarded food, disposable eating utensils, newspapers, drink containers of all kinds, disposable diapers, broken glass, construction debris, grass clippings, brush and inert fill of any kind.

"Run at Large" means an animal being at a place other than the premises of the owner or custodian of the animal and the animal not being Under Control Of the owner or custodian.

"Trap" means a body-gripping trap, box trap, cage trap or net used to capture an animal or invertebrate, and "trapping" "trapper" and the verb "trap" have corresponding meanings;

"Under Control Of" means when an animal is unleashed, that the animal is close to the owner or custodian, within sight and earshot of the owner or custodian, and that it responds to voice commands and is prevented from approaching within one (1) meter of any animal or person without such person's consent.

"Use Agreement" means an agreement with the County and a person, user group or organization outlining all the requirements for use of a County Forest or County Land.

"Vehicle" shall have the same meaning as defined in the *Highway Traffic Act*, R.S.O. 1990, c. H.8, and includes any vehicle drawn, propelled or driven by any kind of power including muscular power, but includes a Motorized Snow Vehicle and excludes a dog sled, child's wagon, child's sleigh, a baby carriage or stroller, and a wheelchair or similar device (motorized or otherwise) used by an individual due to a disability.

# PART 2 - USES DECLARED

- 2.1 The Council of the County of Oxford hereby declares the use of the lands known as the County Forests to be for "forestry purposes" that is to include the production of wood and wood products, provision of proper environmental conditions for wildlife, protection against flood and erosion, recreation and protection and production of water supplies.
- 2.2 The Council of the County of Oxford hereby declares the use of the lands known as the County Lands to be for "forestry purposes and agricultural purposes" that is to include the production of wood and wood products, production of agricultural products including food and fodder, provision of proper environmental conditions for wildlife, protection against flood and erosion, recreation and protection and production of water supplies.

# PART 3 - GENERAL PROHIBITED ACTIVITIES

- 3.1 No person shall in a County Forest or on County Land:
  - a) litter, dump or dispose of any foreign material or Refuse, including liquid waste;
  - b) have open fires;
  - c) discharge Fireworks;
  - d) camp;
  - e) consume or possess Liquor;
  - f) conduct target practice;
  - g) carry or discharge a firearm, pellet gun, BB type gun, paintball gun, slingshot, long-bow, cross-bow, catapult or other dangerous weapon except as otherwise permitted by the provisions of this Bylaw;
  - h) cut, prune, dig or gather trees, shrubs, groundcover or firewood;
  - i) construct unauthorized structures;
  - j) allow an animal to Run at Large;
  - k) construct tree stands, blind shelters or permanent structures with use of nails or fasteners;
  - I) remove, alter, deface or destroy any County sign, gate or fence;
  - m) install an unauthorized sign of any kind;
  - n) interfere with or disrupt logging activities;
  - o) construct an unauthorized trail; and
  - p) trap.
- 3.2 No person shall use a Vehicle in a County Forest or on County Land, including on a Designated Trail or Hiking Trail, except in

accordance with the provisions of this By-law.

- 3.3 No person shall Hunt in a County Forest or on County Land except in accordance with the provisions of this By-law.
- 3.4 No person shall disobey a posted sign in a County Forest or on County Land.
- 3.5 No person shall restrict, obstruct or impede public access to any portion of a County Forest or County Land, including on a Designated Trail or Hiking Trail, without authorization.

# PART 4 – GENERAL APPROVED ACTIVITIES

- 4.1 The following activities are generally permitted in County Forests and on County Land, subject to posted signage:
  - a) walking, running and hiking;
  - b) cross country skiing and snowshoeing;
  - c) orienteering and geocaching;
  - d) dog sledding;
  - e) dog walking Under Control Of or on a leash no longer than 2 metres in length;
  - f) Biking;
  - g) operating a Motorized Snow Vehicle on OFSC Designated Trails provided a valid OFSC permit has been obtained;
  - h) operating an Off-Road Vehicle on OFATV or OFTR Designated Trails provided a valid OFATV or OFTR permit has been obtained;
  - i) Hunting and fishing in selected County Forests or County Lands as designated in Schedule "C" (gun and bow hunting), Schedule "D" (bow hunting only) attached hereto, in accordance with provincial and federal hunting and fishing regulations provided that Hunters are members of an organization listed in Schedule "F" and produce proof of valid membership in an organization listed in Schedule "F" or an accepted alternative listed in Schedule "F" upon the request of an Officer and Hunters are only permitted to use portable and temporary tree stands and ladders; and
  - j) harvesting non-wood forest products such as tree seeds/cones or mushrooms for personal use.
- 4.2 Those uses approved through the execution of a Use Agreement with the County.

# PART 5 – ADMINISTRATION

- 5.1 The Director of Public Works is authorized to administer and enforce this By-law.
- 5.2 The Director of Public Works may as he or she deems necessary for the administration of County Forest and County Land, the preservation and protection of County Forest and County Land, or to ensure public safety:

- a) prohibit or vary any activity or use in the County Forest or on County Land that is otherwise permitted pursuant to this Bylaw;
- b) cause signs to be erected describing any of the provisions of this By-law, or restricting or limiting the use or attendance on any part or portion of the County Forest and County Land in the interest of the preservation and protection of County Forest and County Land and to ensure public safety or well-being;
- c) Enforce the provisions of this By-law through appropriate authorities.
- 5.3 Council has determined that, in consideration of the number of people, the size of the geographic area and the time period affected by the exercise of the powers delegated by Part 5, the said powers are of a minor nature.

# PART 6 - USE AGREEMENTS

- 6.1 No person shall conduct an Organized Event in a County Forest or on County Land without an executed Use Agreement from the County.
- 6.2 An organization that wishes to use a County Forest or County Land for the purpose of establishing a Designated Trail or for such other purpose as deemed appropriate by the County is required to enter into a Use Agreement.
- 6.3 A person(s) or organization entering into a Use Agreement with the County may be required to pay a fee as established in the Use Agreement.
- 6.4 No person or organization who has entered into a Use Agreement with the County shall contravene any terms of the Use Agreement.

# PART 7 - ENFORCEMENT AND PENALTY

- 7.1 Where any person contravenes any provisions of this By-law, such person is subject to the provisions of the *Trespass to Property Act.*
- 7.2 An Officer may enforce the provisions of this By-law.
- 7.3 An Officer may order a person believed to be in contravention of this By-law to:
  - a) cease the activity that is in contravention of this By-law; and/or
  - b) leave the County Forest or County Land.
- 7.4 Where any person contravenes any of the provisions of this By-law, the permission of such person to remain in the County Forest or on County Land is revoked.

- 7.5 Any person who is alleged to have contravened any section of this Bylaw shall identify themselves to an Officer upon request. Failure to do so shall be deemed to have hindered or obstructed the Officer in the execution of their duties.
- 7.6 Any person who provides false information to an Officer shall be deemed to have hindered or obstructed the Officer in the execution of their duties.
- 7.7 No person shall hinder or obstruct an Officer in the enforcement of this By-law.
- 7.8 Any person who contravenes any provision of this By-law is guilty of an offence and is liable to a fine and any other penalties imposed pursuant to the *Provincial Offences Act*, R.S.O. 1990, c. P.33, as amended.
- 7.9 Every person guilty of an offence under this By-law may, if permitted under the *Provincial Offences Act*, R.S.O 1990, c. P.33, pay a set fine, and the Chief Justice of the Ontario Court of Justice shall be requested to establish, pursuant to the *Provincial Offences Act*, R.S.O 1990, c. P.33, set fines in accordance with Schedule "E" of this By-law.
- 7.10The court in which the conviction has been entered and any court of competent jurisdiction thereafter may make an order prohibiting the continuation or repetition of the offence by the person convicted, and such order shall be in addition to any other penalty imposed by the court on the person convicted.

# PART 8 – APPLICABLE LAW

8.1 Every person who uses a County Forest or County Land is subject to all applicable municipal by-laws and all provincial and federal laws and regulations, and any person violating any by-law or law may be required to leave the County Forest or County Land.

### PART 9 - MISCELLANEOUS

### Short title

9.1 This By-law may be referred to as the County Forests and County Lands Recreation By-law.

### Severability

9.2 It is declared that notwithstanding that any Part or Parts of this By-law, or sections thereof, may be found by any court to be bad or illegal or beyond the power of the Council to enact, such Part or Parts or sections thereof shall be deemed to be severable and that all other Parts or sections of this By-law are separate and independent therefore and enacted as such.

9.3 That amendments to Schedules "A" through "D" of a minor housekeeping nature (such as but not restricted to dates, names, titles) may be adopted by resolution of Council but substantive revisions (such as but not restricted to roles, responsibilities, procedures) shall be adopted by By-law.

### Repeal

- 9.4 That By-law No. 5854-2016 is hereby repealed.
- 9.5 That Schedules "A" through "F" shall form part of this By-law.
- 9.6 That the set fines in Schedule "E" come into force and effect upon approval by the Chief Justice of the Ontario Court of Justice.
- 9.7 That this By-law shall come into force and effect on the date of passing.

READ a first and second time this twenty-fourth day of January, 2024.

READ a third time and finally passed this twenty-fourth day of January, 2024.



Marcus Ryan Marcus Ryan (Jan 24, 2024 12:22 EST) MARCUS RYAN, WARDEN Chloe Senior CHLOE SENIOR, CLERK

# SCHEDULE "A"

# BY-LAW NO. 6606-2024

# COUNTY FORESTS

INSET MAP	ADDRESS	LEGAL DESCRIPTION
1. CHESNEY TRACT	846033 TOWNSHIP ROAD 9 BLANDFORD- BLENHEIM TWP, 866046 TOWNSHIP ROAD 10 BLANDFORD-	PT LT 5 CON 9 BLANDFORD AS IN BD8694 & BD8697, S/T A11553; BLANDFORD- BLENHEIM
	<b>BLENHEIM TWP</b>	
2. CREDITVILLE TRACT	814929 MUIR LINE NORWICH TWP	PT LT 1 CON 1 EAST OXFORD AS IN EO10914; NORWICH
3. DRUMBO TRACT	807297 OXFORD ROAD 29 BLANDFOR D-	PT LT 9 CON 7 BLENHEIM PT 4 & 5, 41R273; BLANDFORD-BLENHEIM
	BLENHEIM TWP	
4. EMBRO TRACT	<i>Part A</i> 355892 35th LINE ZORRA TWP <i>Part B</i> 843932 ROAD 84 ZORRA TWP	Part A PT LT 15 CON 4 WEST ZORRA AS IN WZ11865, W OF 416676 EXCEPT AS SHOWN ON PL997; ZORRA Part B PT LT 15 CON 4 WEST ZORRA AS IN WZ11865, E OF 416676 EXCEPT AS SHOWN ON PL997 AND EXCEPT A33720; ZORRA
5. HALL TRACT	847021 TOWNSHIP ROAD 9 BLANDFORD- BLENHEIM TWP, 896197 OXFORD ROAD 3 BLANDFORD- BLENHEIM TWP	LT 13 CON 9 BLENHEIM EXCEPT PT 23, 24 & 25, 41R1617 AND PL831; S/T A11447; BLANDFORD-BLENHEIM
6. LAKESIDE TRACT 7. MCBETH TRACT	Part A 236697 23rd LINE ZORRA TWP Part B 236658 23rd LINE ZORRA TWP 363398 MCBETH RD SOUTH/WEST	Part A PT LT 28 CON 11 EAST NISSOURI PT 1 41R6537, S/T BENEFICIARIES INTEREST IN A86852; ZORRA Part B PT LT 27-28 CON 12 EAST NISSOURI AS IN EN12255; ZORRA PT LT 24 CON 3 DEREHAM AS IN DE20323; SOUTH-WEST OXFORD
8. VANCE TRACT	OXFORD TWP 565948 TOWERLINE RD NORWICH TWP	PT LT 3 CON 2 EAST OXFORD AS IN 211122; S/T EO10272, EO6644;
9. ZENDA TRACT	364790 EVERGREEN ST NORWICH TWP	NORWICH PT LT 25-26 CON 3 NORTH NORWICH AS IN NN13330, NN12395, NN11188; S/T NN13330; S/T INTEREST IN NN13330; NORWICH

### SCHEDULE "A" BY-LAW NO. 6606-2024 **OXFORD COUNTY FORESTS - INSET MAPS**

CHESNEY TRACT 846033 TOWNSHIP 9 1 866046 TOWNSHIP ROAD 10 **BLANDFORD-BLENHEIM TWP** 



**EMBRO TRACT** 843932 ROAD 84 4 355892 35th LINE **ZORRA TWP** 



**MCBETH TRACT 7** 363398 MCBETH RD SOUTH/WEST OXFORD TWP



**CREDITVILLE TRACT 2** 814929 MUIR LINE NORWICH TWP



HALL TRACT

5



847021 TOWNSHIP ROAD 9

896197 OXFORD ROAD 3

VANCE TRACT **8** 565948 TOWERLINE RD **NORWICH TWP** 



**DRUMBO TRACT 3** 807297 OXFORD ROAD 29 **BLANDFORD-BLENHEIM TWP** 



LAKESIDE TRACT 236658 23rd LINE 6 236697 23rd LINE **ZORRA TWP** 

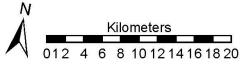


ZENDA TRACT 9 364790 EVERGREEN ST NORWICH TWP



Schedule "A" County Forests - Property Locations





# SCHEDULE "B"

# COUNTY LANDS

INSET MAP	ADDRESS	LEGAL DESCRIPTION
1. WEST ZORRA	335381 33rd LINE ZORRA	PT LT 7 CON 2 WEST ZORRA AS IN
(EMBRO) CLOSED LANDFILL	TWP	A42339; ZORRA
2. NORTH OXFORD	622914 ROAD 62 ZORRA	PT LT 22 CON 4 NORTH
(THAMESFORD)	TWP	DORCHESTER PT 1 & 2, 41R1266;
CLOSED		ZORRA
	256321 25th LINE ZORRA	
3. LAKESIDE CLOSED	TWP	PT LT 22 CON 12 EAST NISSOURI PT
LANDFILL		1, 41R1268; S/T A10689; ZORRA
4. HIGHLAND	884135 ROAD 88 ZORRA	WEST ZORRA CON 5 PT LOT 21;RP
SHOP BUFFER	TWP	41R9439 PARTS 4 6 TO 9
PROPERTY		41134331 AI(13 4 0 10 3
5. OXFORD	Part A:	Part A:
COUNTY	227 WILLIAM ST S EAST	PT LTS 34-35 CON 13 EAST ZORRA
TAVISTOCK	ZORRA <i>Part B:</i>	AS IN PL CO54788; PT LT 34-35 CON
LAGOON	TAVISTOCK TWP	13 <b>Part B:</b>
	MARIA ST, WILLIAM	PT LTS 34-35 CON 13 EAST ZORRA
	ST.	AS IN PL CO54788; PT LT 34-35 CON
	Village of TAVISTOCK	13 EAST ZORRA, PARTS 2, 3, 4, 5 & 7
	3	41R2380 AND PART 1 41R3311; PT
		LT
		23 PL 1609; PT LT 34-35 CON 13
		EAST ZORRA, PART 2 41R9205
		SUBJECT TO AN EASEMENT AS IN
		A52243 SUBJECT TO AN EASEMENT
		AS IN A58754 TOWNSHIP OF EAST
		ZORRA- TAVISTOCK
6. OXFORD	906885 TOWNSHIP ROAD	PT LT 16 CON 12 BLENHEIM PT 2, 3 &
COUNTY	12 BLANDFORD-BLENHEIM	5 41R515; BLANDFORD-BLENHEIM
PLATTSVILLE	TWP	
LAGOON		
7. BLANDFORD-	Part A	Part A
BLENHEIM	Address: 846651 TOWNSHIP	PT LT 19 CON 9 BLENHEIM PT 1-7
CLOSED	ROAD 9 BLANDFORD-	41R1264; BLANDFORD-BLENHEIM
LANDFILL	BLENHEIM TWP Part B	Part B
	856141 KING RD	PT LT 19 CON 9 BLENHEIM PT 1
	BLANDFORD-BLENHEIM	41R2900; BLANDFORD-BLENHEIM
	TWP	
8. EAST OXFORD	445286 GUNN'S HILL RD	PT LT 14 CON 7 EAST OXFORD AS IN
CLOSED LANDFILL	NORWICH TWP	A96848; NORWICH
9. FORMER		PT LT 1-3 CON 10 DEREHAM AS IN
BRANTFORD,		408233; DESCRIPTION MAY NOT BE
NORFOLK, AND		ACCEPTABLE IN FUTURE AS IN
PORT BURWELL		408233; SWOXFORD/TILLSONBURG
RAILROAD RIGHT		
OF WAY FROM		
CRANBERRY LINE,		
TO ZENDA 10. HOLBROOK		
CLOSED	345071 QUAKER ST	PT LT 20-21 CON 3 NORTH
	NORWICH TWP	NORWICH AS IN 355259, 279881;

LANDFILL		NORWICH
11. HOLBROOK CLOSED LANDFILL BUFFER LANDS	345071 QUAKER ST NORWICH TWP	PT LT 20-21 CON 3 NORTH NORWICH AS IN 355259, 279881; NORWICH
12. OXFORD COUNTY NORWICH LAGOONS		<b>Part A</b> BLK V, W, Y PL 271; PT LT 764 PL 955; PT PHEBE ST PL 271 CLOSED BY B23604, PT 1, 41R149; NORWICH

		Part B
		Рап В PT LT 6 CON 5 NORTH NORWICH PT 1, 41R5660; NORWICH Part C
		BLK X PL 271; NORWICH
		Part D
		PT LT 6-7 CON 5 NORTH NORWICH; NORWICH
13. OTTERVILLE	Part A	Part A
CLOSED LANDFILL	772481 HIGHWAY 59	PT LT 8 CON 9 SOUTH NORWICH AS
CLOSED LANDFILL	NORWICH TWP	
	Part B	IN B19013 & A78090; NORWICH <i>Part B</i>
	772489 HIGHWAY 59	Part B PT LT 8 CON 9 SOUTH NORWICH
	NORWICH TWP	PT 1 & 2, 41R4321; NORWICH
14. TILLSONBURG CLOSED LANDFILL		PT LT 1-2 CON 5 NTR MIDDLETON PARTS 14, 16, 17 & 18 41R-8326 SUBJECT TO AN EASEMENT OVER PARTS 14, 16, 17 & 18 41R8326 IN FAVOUR OF PT LT 1-2 CON 5 NTR MIDDLETON PARTS 1, 2, 3, 4, 13 & 15 41R8326 AS IN CO85675 TOGETHER WITH AN EASEMENT OVER PT LT 1-2 CON 5 NTR MIDDLETON PART 13 41R8326 AS IN CO85676 TOWN OF
		TILLSONBURG
15. OXFORD COUNTY WASTE MANAGEMENT FACILITY BUFFER LANDS	Part A 384108 SALFORD RD SOUTH/WEST OXFORD TWP , 384134 SALFORD RD	<i>Part A</i> PT LT 10-12 CON 2 DEREHAM AS IN 278552, 436453, 436452, PL1560 & PT 1, 41R1300; S/T 268282, A31597,
LANDS	Part B 384152 SALFORD RD SOUTH/WEST OXFORD	A32793, DE19973, DE19974; SOUTH- WEST OXFORD <i>Part B</i>
	TWP	PT LT 10 CON 2 DEREHAM PT 1, 41R655; SOUTH-WEST OXFORD
16. OXFORD COUNTY WASTE MANAGEMENT FACILITY	384060 SALFORD RD SOUTH/WEST OXFORD TWP	PT LT 10-12 CON 2 DEREHAM AS IN 278552, 436453, 436452, PL1560 & PT 1, 41R1300; S/T 268282, A31597, A32793, DE19973, DE19974; SOUTH-WEST
		OXFORD

	Dout A
17. OXFORD	Part A
COUNTY	PT LT 19 N OF MAIN ST, 20 N OF
THAMES RIVER	MAIN ST, 21 N OF MAIN ST, 22 N OF
WETLANDS	MAIN ST, 23 N OF MAIN ST, 24 N OF
	MAIN ST PL
	154 PT 2, 41R6381; S/T 430960; S/T
	BENEFICIARIES INTEREST IN
	430960; SOUTH-WEST OXFORD
	Part B
	PT LT 19 N OF MAIN ST, 20 N OF
	MAIN ST, 21 N OF MAIN ST, 22 N OF
	MAIN ST, 23 N OF MAIN ST, 24 N OF
	MAIN ST PL
	154 PT 2, 41R6381; S/T 430960; S/T
	BENEFICIARIES INTEREST IN
	430960; SOUTH-WEST OXFORD
	Part C
	PT LT 23-27 CON 1 NORTH OXFORD;
	EAST ZORRA-TAVISTOCK
	Part D
	PT LT 4-6 CON BROKEN FRONT
	WEST OXFORD; SOUTH-WEST
	OXFORD
	Part E
	PT LT 2-4 CON BROKEN FRONT
	WEST OXFORD; SOUTH-WEST
	OXFORD
	Part F
	PT LT 2 CON BROKEN FRONT WEST
	OXFORD; SOUTH-WEST OXFORD

SOUTH/WEST OXFORD TWP462288 (FIRSTLY); SOUTH-WEST OXFORD AS IN OXFORDPart CPart CSOUTH/WEST OXFORD TWPPart DPart D484981 SWEABURG RDSOUTH/WEST OXFORD TWPPart E484927 SWEABURG RDSOUTH/WEST OXFORD TWPPart F484907 SWEABURG RDSOUTH/WEST OXFORD TWPPart F484907 SWEABURG RDSOUTH/WEST OXFORD TWPPart G504834 OLD STAGE RDNORWICH TWPNORWICH TWPPart G504834 OLD STAGE RDNORWICH TWPPart I454928 SWEABURG RDSOUTH/WEST OXFORD TWP454928 SWEABURG RDSOUTH/WEST OXFORD TWPFart I484958 SWEABURG RDSOUTH/WEST OXFORD TWPFart J484920 SWEABURG RDSOUTH/WEST OXFORD TWPSOUTH/WEST OXFORD
484981 SWEABURG RD SOUTH/WEST OXFORD TWPPart E 484827 SWEABURG RD SOUTH/WEST OXFORD TWP205467; SOUTH-WEST OXFORD AS IN 205467; SOUTH-WEST OXFORD AS IN 462288; SOUTH-WEST OXFORD AS IN 462288; SOUTH-WEST OXFORD AS PT LT 1-2 CON 3 WEST OXFORD AS MO4730, W04771 & W07390 EXCEPT PT 1, 41784208, 462288 & OLD STAGE ROAD N OF COUNTY RD 12; SOUTH- WEST OXFORD Part G SOUTH/WEST OXFORD TWPPart G 504834 OLD STAGE RD NORWICH TWPPart G Part G S04834 OLD STAGE RD NORWICH TWPPart G Part G Part GPart G S04834 OLD STAGE RD NORWICH TWPPart G Part G S04834 OLD STAGE RD NORWICH TWPPart G Part G Part GPart G S04834 OLD STAGE RD NORWICH TWPPart G Part G Part GPart G Part G Part G Part G Part GPart I 484958 SWEABURG RD SOUTH/WEST OXFORD TWPPart I Part J 484920 SWEABURG RD SOUTH/WEST OXFORD TWPPart J Part
484827 SWEABURG RD SOUTH/WEST OXFORD TWPPT LT 3 CON 3 WEST OXFORD AS IN 462288; SOUTH-WEST OXFORD AS Part F 484907 SWEABURG RD SOUTH/WEST OXFORD TWPPart F PT LT 1-2 CON 3 WEST OXFORD AS Part G 504834 OLD STAGE RD NORWICH TWPPart G Part G 504834 OLD STAGE RD NORWICH TWPPart G PT LT 21-22 CON 4 EAST OXFORD PT 1-6 41R5661 EXCEPT PT 1 41R7303; S/T 389369; NORWICH Part H Legal Description: PT LT 21-22 CON 4 EAST OXFORD; PT RDAL BTN TWP OF EAST OXFORD & TWP OF WEST OXFORD CLOSED BY UNREGISTERED BYLAW 237 AS IN 414136 DESCRIPTION MAY NOT BE ACCEPTABLE IN THE FUTURE AS IN 414136; SOUTH-WEST OXFORD AS IN A5694 EXCEPT B10294; SOUTH-WEST OXFORD CON 3 WEST OXFORD AS IN A5694 EXCEPT B10294; SOUTH-WEST OXFORD AS IN SOUTH/WEST OXFORD TWPPart J 484920 SWEABURG RD SOUTH/WEST OXFORD TWPPT LT 2 CON 3 WEST OXFORD AS IN A5694 EXCEPT B10294; SOUTH-WEST OXFORD AS IN A5694 EXCEPT B10294; SOUTH-WEST OXFORD AS IN YOT300 S OF COUNTY RD 12; SOUTH-WEST OXFORD TWP
484907 SWEABURG RD SOUTH/WEST OXFORD TWPPT LT 1-2 CON 3 WEST OXFORD AS IN WO4730, W04771 & W07390 EXCEPT PT 1, 41R4208, 462288 & OLD STAGE ROAD NOF COUNTY RD 12; SOUTH- WEST OXFORD PT DAT 1, 41R4208, 462288 & OLD STAGE ROAD NOF COUNTY RD 12; SOUTH- WEST OXFORD PT 1-6 41R5661 EXCEPT PT 1 41R7303; ST 389369; NORWICH Part H Legal Description: PT LT 21-22 CON 4 EAST OXFORD; PT RDAL BTN TWP OF EAST OXFORD & TWP OF EAST OXFORD BY UNREGISTERED BYLAW 237 AS IN 414136 DESCRIPTION MAY NOT BE ACCEPTABLE IN THE FUTURE AS IN 414136; SOUTH-WEST OXFORD PT DESCRIPTION MAY NOT BE ACCEPTABLE IN THE FUTURE AS IN 414136; SOUTH-WEST OXFORD AS IN A5694 EXCEPT B10294; SOUTH-WEST OXFORD AS IN Part J PAT J 484920 SWEABURG RD SOUTH/WEST OXFORD TWPPT LT 2 CON 3 WEST OXFORD AS IN PAT J PT LT 2 CON 3 WEST OXFORD AS IN PAT JPart J 484920 SWEABURG RD SOUTH/WEST OXFORD TWPPT LT 2 CON 3 WEST OXFORD AS IN VOT300 S OF COUNTY RD 12; SOUTH-
SOUTH/WEST OXFORD TWPWO4730, W04771 & W07390 EXCEPT PT 1, 41R4208, 462288 & OLD STAGE ROAD N OF COUNTY RD 12; SOUTH- WEST OXFORD Part GPart GPart G504834 OLD STAGE RD NORWICH TWPPT LT 21-22 CON 4 EAST OXFORD PT 1-6 41R5661 EXCEPT PT 1 41R7303; S/T 389369; NORWICH Part H Legal Description: PT LT 21-22 CON 4 EAST OXFORD & TWP OF WEST OXFORD & TWP OF WEST OXFORD & TWP OF WEST OXFORD CLOSED BY UNREGISTERED BYLAW 237 AS IN 414136 DESCRIPTION MAY NOT BE ACCEPTABLE IN THE FUTURE AS IN 414136; SOUTH-WEST OXFORD TWPPart J 484958 SWEABURG RD SOUTH/WEST OXFORD TWPPT LT 1 CON 3 WEST OXFORD AS IN A5694 EXCEPT B10294; SOUTH-WEST OXFORD AS IN A5694 EXCEPT B10294; SOUTH-WEST OXFORD AS IN Part JPart J 484920 SWEABURG RD SOUTH/WEST OXFORD TWPPart J PT LT 2 CON 3 WEST OXFORD AS IN W07390 S OF COUNTY RD 12; SOUTH-
504834 OLD STAGE RD NORWICH TWPPT LT 21-22 CON 4 EAST OXFORD PT 1-6 41R5661 EXCEPT PT 1 41R7303; S/T 389369; NORWICH Part H Legal Description: PT LT 21-22 CON 4 EAST OXFORD; PT RDAL BTN TWP OF EAST OXFORD & TWP OF WEST OXFORD CLOSED BY UNREGISTERED BYLAW 237 AS IN 414136 DESCRIPTION MAY NOT BE ACCEPTABLE IN THE FUTURE AS IN 414136; SOUTH-WEST OXFORD TWPPart I 484920 SWEABURG RD SOUTH/WEST OXFORD TWPPT LT 1 CON 3 WEST OXFORD AS IN A5694 EXCEPT B10294; SOUTH-WEST OXFORD Part J 484920 SWEABURG RD SOUTH/WEST OXFORD TWP
EAST OXFORD & TWP OF WEST OXFORD CLOSED BY UNREGISTERED BYLAW 237 AS IN 414136 DESCRIPTION MAY NOT BE ACCEPTABLE IN THE FUTURE AS IN 414136; SOUTH-WEST OXFORDPart I 484958 SWEABURG RD SOUTH/WEST OXFORD TWPPart I PT LT 1 CON 3 WEST OXFORD AS IN A5694 EXCEPT B10294; SOUTH-WEST OXFORDPart J 484920 SWEABURG RD SOUTH/WEST OXFORD TWPPart J PT LT 2 CON 3 WEST OXFORD AS IN WO7390 S OF COUNTY RD 12; SOUTH-
484958 SWEABURG RD SOUTH/WEST OXFORD TWP Part J 484920 SWEABURG RD SOUTH/WEST OXFORD TWP SOUTH/WEST OXFORD TWP
484920 SWEABURG RD SOUTH/WEST OXFORD TWP SOUTH/WEST OXFORD TWP SOUTH- PT LT 2 CON 3 WEST OXFORD AS IN WO7390 S OF COUNTY RD 12; SOUTH-
Part K     Part K       534482 CEDAR LINE     PT LT 21 CON 5 EAST OXFORD AS IN       NORWICH TWP     412674; S/T B14674; NORWICH       Part L     Part L
464865 RIVERS RDLT 1 CON 4 WEST OXFORD; PT LT 2-3SOUTH/WEST OXFORD TWP,CON 4 WEST OXFORD AS IN A4974,534409 CEDAR LINEA35218, WO9447 & WO9212; SOUTH-SOUTH/WEST OXFORD TWP,WEST OXFORD464849 RIVERS RDSOUTH/WEST OXFORD TWP

Part M	Part M
534326 CEDAR LINE	PT LT 21 CON 6 EAST OXFORD AS IN
NORWICH TWP	A5029; NORWICH
Part N	Part N
464837 RIVERS RD	PT LT 3 CON 4 WEST OXFORD AS IN
SOUTH/WEST OXFORD TWP	A34111; SOUTH-WEST OXFORD
Part O	Part O
464852 RIVERS RD	PT LT 3 CON 5 WEST OXFORD AS IN
SOUTH/WEST OXFORD TWP	WO10342 & A27981; SOUTH-WEST
	OXFORD

	Dart D	Part P
	<i>Part P</i> 504918 OLD STAGE RD	Part P PT LT 19-20 CON 4 EAST OXFORD; PT
	NORWICH TWP, 534434	LT 21, 20 CON 5 EAST OXFORD;
	CEDAR LINE NORWICH TWP	RIAL BTN CON 4 & 5 EAST OXFORD AS IN A5036, A6204, A3926, A5144, A22058, & A5092 EXCEPT PT 2 & 4 41R2597 & AS IN A3950 EXCEPT EASEMENTS THEREIN; DESCRIPTION MAY NOT BE ACCEPTABLE IN FUTURE AS IN A5036, A6204, & A22058; NORWICH
19. FORMER CANADIAN		Part A PT LT 27-28 CON 10 SOUTH
NATIONAL RAILWAY RIGHT		NORWICH AS IN 408233; NORWICH <b>Part B</b>
OF WAY FROM ZENDA LINE, TO		PT LT 22-27 CON 9 SOUTH NORWICH AS IN 408233; NORWICH
BASE LINE ROAD, TO OXFORD COUNTY LIMITS	<b>Part C</b> 592611 OXFORD 13 NORWICH TWP	Part C PT LT 22 CON 8 SOUTH NORWICH PARTS 1 TO 4, 41R7283; NORWICH Part D
		PT LT 19-21 CON 8 SOUTH NORWICH
		AS IN 408233, DESCRIPTION MAY NOT
		BE ACCEPTABLE IN FUTURE AS IN 408233; NORWICH SUBJECT TO
		AN EASEMENT OVER PART 1
		41R8823 IN FAVOUR OF PT LT 21 CON 8
		SOUTH NORWICH AS IN R508451 AS IN CO101335
		Part E PT LT 15-19 CON 7 SOUTH
		NORWICH AS IN 408233, DESCRIPTION MAY NOT
		BE ACCEPTABLE IN FUTURE AS
		408233; NORWICH Part F
		PT LT 15 CON 6 NORTH NORWICH PT 3
		41R7114; NORWICH Part G
		PT LT 12-14 CON 6 NORTH NORWICH
		W OF TRAVELLED RD; NORWICH <b>Part H</b>
		PT LT 9-11 CON 6 NORTH NORWICH AS
		IN NN2243, NN2246 & NN2247 E OF
	Part I	TRAVELLED RD; NORWICH Part I
	773125 HIGHWAY 59	PT LT 8-9 CON 5 NORTH

NORWICH TWP	NORWICH AS IN NN3575, NN2242, NN2241 & NN2240; NORWICH
Part J	Part J
773126 HIGHWAY 59	PT LT 5-7 CON 5 NORTH NORWICH AS
NORWICH TWP	IN 408233 EXCEPT PARTS 1-7
	INCLUSIVE 41R8925 TOWNSHIP OF
	NORWICH
Part K	Part K
325864 NORWICH RD	PT LT 5 CON 5 NORTH NORWICH PT 1,
NORWICH TWP	41R2185; NORWICH
	Part L
	PT LT 1-5 CON 4 NORTH NORWICH AS
	IN NN2228, NN2230, NN2231,
	NN2232, NN2350, NN2233, PT 1 41R8253 & PT 6
	41R5519; NORWICH

	1	Dovt M
		Part M RAILWAY BTN LT 77 AND LT 78 PL 396; NORWICH
20. FORMER CANADA SOUTHERN		Part A PT LTS 1 & 2 CON 11 DEREHAM, PART 1 41R7973; SOUTH-WEST OXFORD
RAILWAY COMPANY RAILROAD RIGHT OF WAY FROM THE EAST TOWN LIMIT IN THE TOWN OF TILLSONBURG TO SWIMMING POOL		Part B PT LT 22-28 CON 10 SOUTH NORWICH AS IN SN591, SN726, SN588, SN590, SN594, SN598, SN593, SN659, SN672, SN1031, SN673; PT RDAL BTN CON 10 & 11 SOUTH NORWICH AS IN SN7627 CLOSED BY UNREGISTERED BY-LAW #379; NORWICH Part C
ROAD		PT LT 15-21 CON 10 SOUTH NORWICH AS IN SN578, SN579, SN580, SN581, SN582, SN584, SN585, SN586, SN592, SN595, SN597, SN599, SN661, SN670, SN671, SN897, SN898, SN1006, SN1155, & SN8446; NORWICH Part D
		PT LT 14 CON 10 SOUTH NORWICH AS IN 497644; DESCRIPTION MAY NOT BE ACCEPTABLE IN FUTURE AS IN 497644; NORWICH Part E
		PT LT 8-14 CON 11 SOUTH NORWICH; NORWICH Part F
		PT LT 7 CON 11 SOUTH NORWICH AS IN 497644 W OF PL1269, DESCRIPTION MAY NOT BE ACCEPTABLE IN FUTURE AS IN 497644; NORWICH <b>Part G</b>
		PT LT 1-7 CON 11 SOUTH NORWICH AS IN 497644 E OF PL1269, DESCRIPTION MAY NOT BE ACCEPTABLE IN FUTURE AS IN 497644; NORWICH <b>Part H</b>
		Legal Description: PT GORE OF NORWICH AS IN 497644; NORWICH
21. FORMER CANADA SOUTHERN RAILWAY COMPANY RAILROAD RIGHT OF WAY FROM		Part A PT LT 22-28 CON 11 DEREHAM AS IN 497644; SOUTH-WEST OXFORD Part B PT LT 15-21 CON 11 DEREHAM AS IN DE1884, DE1883, DE1861, DE1772, DE1696, DE1410, DE1291, DE1290,
PIGRAM LINE, IN THE TOWNSHIP OF SOUTH-WEST OXFORD TO QUARTERLINE ROAD IN THE		DE1274, DE1273, DE1272, DE1270, DE1269; SOUTH-WEST OXFORD <b>Part C</b> PT GORE LT BTN LT 14 & 15 CON 11 DEREHAM AS IN DE1258; SOUTH- WEST OXFORD
TOWN OF TILLSONBURG		<i>Part D</i> PT LT 13-14 CON 11 DEREHAM AS IN DE11109, DE1261, DE1260, DE1259, DE1258, DE1257; SOUTH-WEST OXFORD <i>Part E</i>
		PT LT 12 CON 11 DEREHAM; SOUTH-
		Pa

WEST OXFORD
Part F
PT N 1/2 LT 10-11 CON 11 DEREHAM
AS IN DE1697; SOUTH-WEST OXFORD
Part G
PT LT 9 CON 11 DEREHAM; SOUTH-
WEST OXFORD
Part H
PT LT 8 CON 11 DEREHAM AS IN
DE1289; TILLSONBURG

# SCHEDULE "B" OXFORD COUNTY LANDS – INSET MAPS NORTH OXFORD

10 HOLBROOK CLOSED LANDFILL



HIGHLAND PATROL YARD OTTERVILLE 13 CLOSED LANDFILL



11 HOLBROOK CLOSED LANDFILL BUFFER LANDS



**5** OXFORD COUNTY **5** TAVISTOCK LAGOON BUFFER PROPERTY



12 OXFORD COUNTY NORWICH LAGOONS



OXFORD COUNTY
OXFORD COUNTY
SASTE MANAGEMENT
FACILITY BUFFER LANDS



16 OXFORD COUNTY WASTE MANAGEMENT FACILITY



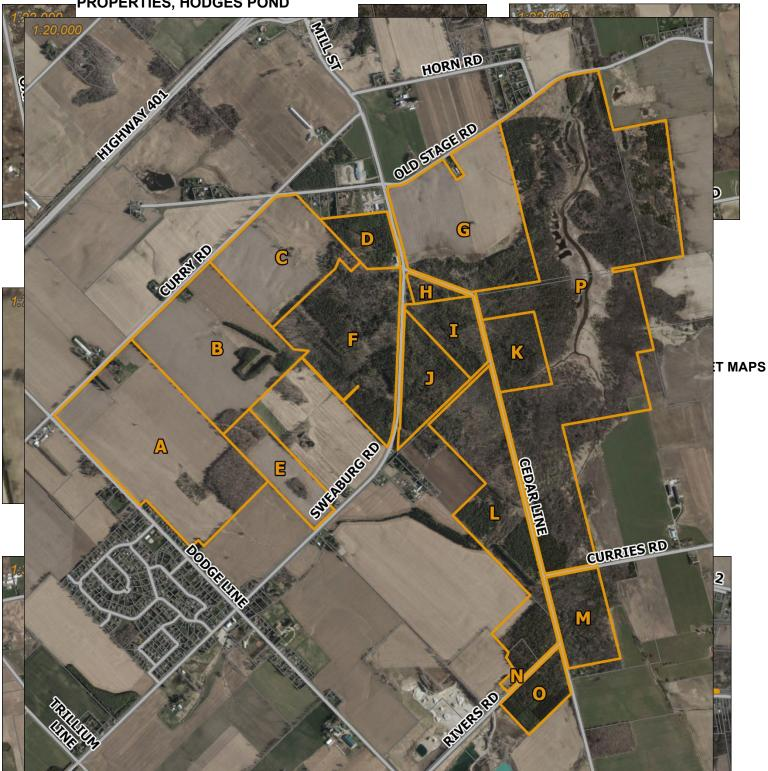
17 OXFORD COUNTY THAMES RIVER WETLANDS

LINE





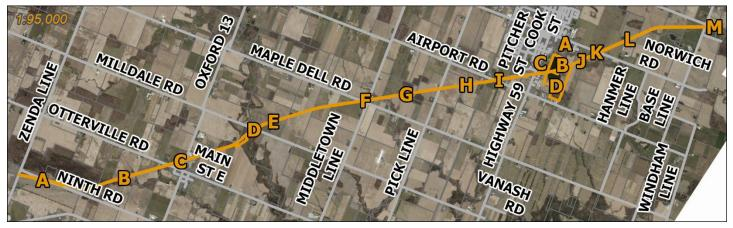
Page 22 | 35



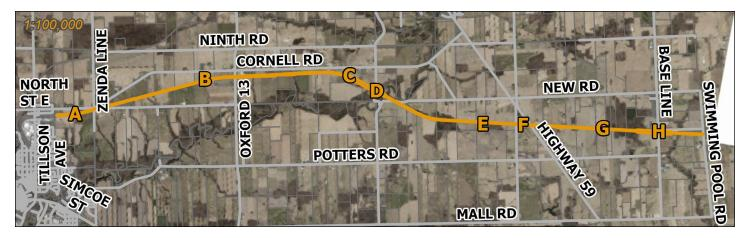
# 18 THORNTON WELLFIELD PROPERTIES, HODGES POND

Page 23 | 35

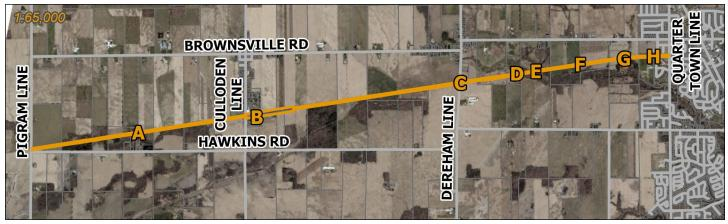
**19** FORMER CANADIAN NATIONAL RAILWAY RIGHT OF WAY ZENDA LINE TO WINDHAM LINE TO OXFORD COUNTY LIMITS IN NORWICH TWP



20 FORMER CANADA SOUTHERN RAILWAY COMPANY RAILROAD RIGHT OF WAY EAST OF TILLSONBURG TOWN LIMIT TO SWIMMING POOL ROAD IN NORWICH

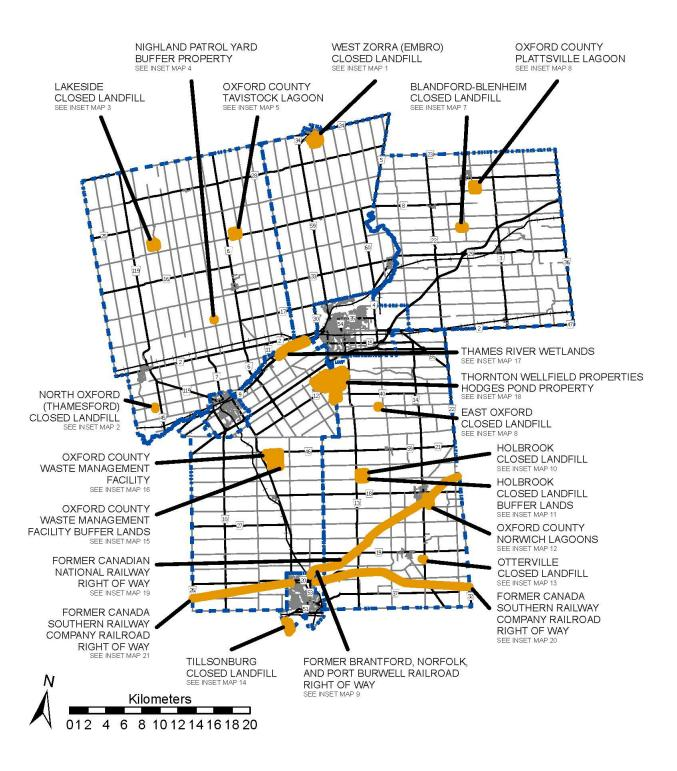


21 FORMER CANADA SOUTHERN RAILWAY COMPANY RAILROAD RIGHT OF WAY FROM PIGRAM LINE IN SOUTH-WEST OXFORD TWP TO QUARTERLINE ROAD IN TILLSONBURG



Page 24 | 35

# Schedule "B" County Lands - Property Locations



#### SCHEDULE "C" BY-LAW NO. 6606-2024

COUNTY FORESTS OR COUNTY LANDS WHERE HUNTING (GUN OR BOW) PERMITTED

INSET MAP	ADDRESS	LEGAL DESCRIPTION
1. CHESNEY TRACT	846033 TOWNSHIP	
	ROAD 9	BD8694 & BD8697, S/T A11553;
	BLANDFORD-	BLANDFORD- BLENHEIM
	BLENHEIM	
	TWP, 866046	
	TOWNSHIP	
	ROAD 10	
	BLANDFOR	
2. CREDITVILLE	BLENHEIM TWP 814929 MUIR LINE	PT LT 1 CON 1 EAST OXFORD AS IN
TRACT	NORWICH TWP	EO10914; NORWICH
3. DRUMBO TRACT	807297 OXFORD	PT LT 9 CON 7 BLENHEIM PT 4 & 5,
	ROAD 29	41R273; BLANDFORD-BLENHEIM
	BLANDFORD-	
	BLENHEIM TWP	
4. HALL TRACT	847021 TOWNSHIP	LT 13 CON 9 BLENHEIM EXCEPT PT
	ROAD 9	23, 24 & 25, 41R1617 AND PL831; S/T
	BLANDFORD-	A11447; BLANDFORD-BLENHEIM
	BLENHEIM	
	TWP, 896197	
	OXFORD ROAD 3	
	BLANDFOR	
	D-	
	BLENHEIM TWP	
5. LAKESIDE TRACT	Part A	Part A
	236697 23rd LINE	PT LT 28 CON 11 EAST NISSOURI PT 1
	ZORRA TWP	41R6537, S/T BENEFICIARIES
		INTEREST IN A86852; ZORRA
	Part B	Part B
	236658 23rd LINE ZORRA TWP	PT LT 27-28 CON 12 EAST NISSOURI AS IN EN12255; ZORRA
6. MCBETH TRACT	363398 MCBETH	PT LT 24 CON 3 DEREHAM AS IN
	RD	DE20323; SOUTH-WEST OXFORD
	SOUTH/WEST	DE20323, 300111-WEST 0XI 0ND
	OXFORD TWP	
7. VANCE TRACT	565948	PT LT 3 CON 2 EAST OXFORD AS IN
		211122; S/T EO10272, EO6644; NORWICH
8. ZENDA TRACT	NORWICH TWP 364790	PT LT 25-26 CON 3 NORTH NORWICH
	EVERGREEN ST	AS IN NN13330, NN12395, NN11188;
	NORWICH TWP	S/T NN13330; S/T INTÉREST IN
		NN13330; NORWICH



**VANCE TRACT** 7 565948 TOWERLINE RD **NORWICH TWP** 



HALL TRACT 4 847021 TOWNSHIP ROAD 9 896197 OXFORD ROAD 3 **BLANDFORD-BLENHEIM TWP** 



**CHESNEY TRACT** 846033 TOWNSHIP 9 1 866046 TOWNSHIP ROAD 10 **BLANDFORD-BLENHEIM TWP** 



**ZENDA TRACT** 

**NORWICH TWP** 

ZENDA LINE

**8** 364790 EVERGREEN ST

EVERGREENST

QUAKER ST

LAKESIDE TRACT 5 236658 23rd LINE 236697 23rd LINE ZORRA TWP



**CREDITVILLE TRACT** 2 814929 MUIR LINE **NORWICH TWP** 

DRUMBO TRACT 807297 OXFORD ROAD 29 3 **BLANDFORD-BLENHEIM TWP** 

SCHEDULE "C" BY-LAW NO. 6606-2024 COUNTY FORESTS OR COUNTY LANDS WHERE HUNTING (GUN OR BOW) PERMITTED - INSET MAPS



SOUTH/WEST OXFORD TWP

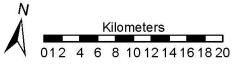






Schedule "C" County Forest Or County Lands Where Hunting (Gun or Bow) Permitted





# SCHEDULE "D" BY-LAW NO. 6606-2024

# COUNTY FORESTS OR COUNTY LANDS WHERE HUNTING (BOW ONLY) PERMITTED

INSET MAP	ADDRESS	LEGAL DESCRIPTION
1. HOLBROOK CLOSED LANDFILL BUFFER	345071 QUAKER ST NORWICH TWP	PT LT 20-21 CON 3 NORTH NORWICH AS IN 355259, 279881; NORWICH
LANDS		
2. OXFORD COUNTY WASTE MANAGEMENT FACILITY BUFFER LANDS	Part A 384108 SALFORD RD SOUTH/WEST OXFORD TWP , 384134 SALFORD RD	<i>Part A</i> PT LT 10-12 CON 2 DEREHAM AS IN 278552, 436453, 436452, PL1560 & PT 1, 41R1300; S/T 268282, A31597, A32793, DE19973, DE19974; SOUTH-WEST
	Part B 384152 SALFORD RD SOUTH/WEST OXFORD TWP	PT LT 10 CON 2 DEREHAM PT 1, 41R655; SOUTH-WEST OXFORD
3. THORNTON WELLFIELD PROPERTIES	Part A 524802 CURRY RD SOUTH/WEST OXFORD TWP	Part A PT LT 4 CON 3 WEST OXFORD AS IN 457544 (FIRSTLY); SOUTH-WEST OXFORD
		<i>Part B</i> PT LT 2-3 CON 3 WEST OXFORD AS IN 462288 (FIRSTLY); SOUTH-WEST OXFORD
	TWP <b>Part C</b> 524912 CURRY RD SOUTH/WEST OXFORD TWP	<i>Part C</i> PT LT 2 CON 3 WEST OXFORD AS IN 455072; SOUTH-WEST OXFORD
	Part D 484981 SWEABURG RD SOUTH/WEST OXFORD TWP	<i>Part D</i> PT LT 1 CON 3 WEST OXFORD AS IN 205467; SOUTH-WEST OXFORD
	<i>Part E</i> 484827 SWEABURG RD	<i>Part E</i> PT LT 3 CON 3 WEST OXFORD AS IN 462288; SOUTH-WEST OXFORD
		<i>Part F</i> PT LT 1-2 CON 3 WEST OXFORD AS IN WO4730, WO4771 & WO7390 EXCEPT
	TWP	PT 1, 41R4208, 462288 & OLD STAGE ROAD N
	<i>Part G</i> 504834 OLD STAGE RD NORWICH TWP	OF COUNTY RD 12; SOUTH-WEST OXFORD <b>Part G</b> PT LT 21-22 CON 4 EAST OXFORD PT 1- 6 41R5661 EXCEPT PT 1 41R7303; S/T
		389369; NORWICH Part H Legal Description: PT LT 21-22 CON 4 EAST

	OXFORD; PT RDAL BTN TWP OF EAST OXFORD & TWP OF WEST OXFORD CLOSED BY UNREGISTERED BYLAW 237 AS IN 414136 DESCRIPTION MAY NOT BE ACCEPTABLE IN THE FUTURE AS IN
	414136; SOUTH-WEST OXFORD
Part I	Part I
484958 SWEABURG RD	PT LT 1 CON 3 WEST OXFORD AS IN A5694
	EXCEPT B10294; SOUTH-WEST OXFORD
TWP	
Part J	Part J
	PT LT 2 CON 3 WEST OXFORD AS IN
SOUTH/WEST OXFORD	,,
TWP	WEST OXFORD
Part K	Part K
534482 CEDAR LINE	PT LT 21 CON 5 EAST OXFORD AS IN
NORWICH TWP	412674; S/T B14674; NORWICH

4. OXFORD COUNTY THAMES RIVER WETLANDS	Part L 464865 RIVERS RD SOUTH/WEST OXFORD TWP, 534409 CEDAR LINE SOUTH/WEST OXFORD TWP, 464849 RIVERS RD SOUTH/WEST OXFORD TWP Part M 534326 CEDAR LINE NORWICH TWP Part N 464837 RIVERS RD SOUTH/WEST OXFORD TWP Part P 504918 OLD STAGE RD NORWICH TWP, 534434 CEDAR LINE NORWICH TWP	Part L LT 1 CON 4 WEST OXFORD; PT LT 2-3 3 CON 4 WEST OXFORD AS IN A4974, A35218, WO9447 & WO9212; SOUTH-WEST OXFORD Part M PT LT 21 CON 6 EAST OXFORD AS IN A5029; NORWICH Part N PT LT 3 CON 4 WEST OXFORD AS IN A34111; SOUTH-WEST OXFORD AS IN WO10342 & A27981; SOUTH- WEST OXFORD Part P PT LT 19-20 CON 4 EAST OXFORD; PT LT 21, 20 CON 5 EAST OXFORD; PT RDAL BTN CON 4 & 5 EAST OXFORD AS IN A5036, A6204, A3926, A5144, A22058, & A5092 EXCEPT PT 2 & 4 41R2597 & AS IN A3950 EXCEPT EASEMENTS THEREIN; DESCRIPTION MAY NOT BE ACCEPTABLE IN FUTURE AS IN A5036, A6204, & A22058; NORWICH Part C PT LT 23-27 CON 1 NORTH OXFORD; EAST ZORRA-TAVISTOCK Part D PT LT 2-4 CON BROKEN FRONT WEST OXFORD; SOUTH-WEST OXFORD Part F PT LT 2-4 CON BROKEN FRONT WEST OXFORD; SOUTH-WEST OXFORD Part F

SCHEDULE "D" (amended November 23, 2016) COUNTY FORESTS OR COUNTY LANDS WHERE HUNTING (BOW ONLY) PERMITTED - INSET



NO TRESPASSING

# /////

**3** THORNTON WELLFIELD PROPERTIES, HODGES POND PROPERTY

1 HOLBROOK CLOSED LANDFILL BUFFER LANDS

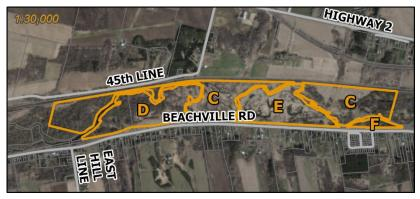


## OXFORD COUNTY 2 WASTE MANAGEMENT FACILITY BUFFER LANDS



**4** THAMES RIVER WETLANDS






MAPS

# Schedule "D" County Forest or Lands Where Hunting (Bow only) Permitted





### SCHEDULE "E"

### BY-LAW NO. 6606-2024

### OFFENCES

### PART I PROVINCIAL OFFENCES ACT

### COUNTY FORESTS AND COUNTY LANDS RECREATION BY-LAW NO. 6606-2024

		COLUMN 2	
		Provision	
ITE	COLUMN 1		COLUMN
M	Short Form	Creating or	3
	Wording	Defining the	Set Fine
		Offence	
1.	Litter, dump or dispose of any foreign		
	material or refuse, including liquid waste	Section 3.1(a)	\$250.00
2.	Start a fire	Section 3.1(b)	\$150.00
3.	Discharge fireworks	Section 3.1(c)	\$100.00
4.	Camp	Section 3.1(d)	\$100.00
5.	Possess or consume intoxicating beverages	Section 3.1(e)	\$100.00
6.	Conduct target practice	Section 3.1(f)	\$100.00
7.	Carry a dangerous weapon	Section 3.1(g)	\$100.00
8.	Discharge a dangerous weapon	Section 3.1(g)	\$100.00
9.	Cut, prune, dig, or gather trees or firewood	Section 3.1(h)	\$100.00
10.	Construct unauthorized structures	Section 3.1(i)	\$100.00
11.	Allow an animal to Run at Large, or on a leash	Section 3.1(j)	\$100.00
12.	longer than 2 metres Construct tree stands or blind shelters	Section 3.1(k)	\$100.00
12.	Remove, alter, deface or destroy a County	3601011 3. I(K)	\$100.00
13.	sign, gate	Section 2 1(1)	\$100.00
	or fence	Section 3.1(I)	\$100.00
14.	Install an unauthorized sign	Section 3.1(m)	\$100.00
15.	Interfere with or disrupt logging activities	Section 3.1(n)	\$100.00
16.	Construct an unauthorized trail	Section 3.1(o)	\$100.00
17.	Тгар	Section 3.1(p)	\$250.00
	Operate a Vehicle other than a cycle		
18.	propelled by muscle power, a Motorized		
10.	Snow Vehicle or an Off-road Vehicle	Section 3.2	\$250.00
19.	Disobey a posted sign	Section 3.4	\$100.00
	Operate a Motorized Snow Vehicle outside of		<i><i><i>ϕ</i></i></i>
20.	an OFSC designated trail	Section 4.1(g)	\$250.00
	Operate a Motorized Snow Vehicle without a	5500011 T. I(g)	φ200.00
21.	valid permit	Section 4.1(g)	\$250.00
	Operate an Off-road Vehicle outside of an		Ψ200.00
22.	OFATV or OFTR designated trail	Section 4.1(h)	\$250.00
23.	Operate an Off-road Vehicle without a valid	Section 4.1(h)	\$250.00
20.	permit		<i>\_</i> 200.00
0.4	Fish in unauthorized County Forests or		
24.	County	Section 4.1(i)	\$100.00
	Lands	()	
25.	Hunt in unauthorized County Forests or		
-	County Lands	Section 4.1(i)	\$250.00
26.	Hunt without Schedule "F" documentation	Section 4.1(i)	\$250.00
27.	Harvesting non-wood forest products for		
21.	commercial use or gain	Section 4.1(k)	\$100.00

### NOTE:

The general penalty provision for the offences listed above is Section 7.8 of By-law No. 6606-2024, a certified copy of which has been filed.

# SCHEDULE "F"

#### 6606-2024

#### ACCEPTED ORGANIZATIONAL INSURANCE OR ALTERNATIVE INSURANCE

- "OFAH" Ontario Federation of Anglers and Hunters.
- "NFALI" National Firearms Association Liability Insurance.
- "CSS" Canadian Shooting Sports.
- Home Owners Liability Insurance in the amount of \$5,000,000.

# 6606-2024 Forest Land Use By-law

Final Audit Report

2024-01-24

Created:	2024-01-24
By:	Chloe Senior (csenior@oxfordcounty.ca)
Status:	Signed
Transaction ID:	CBJCHBCAABAAn4OxwP8XUj5y3BqfWbZ2cc2tgExtIW0K

# "6606-2024 Forest Land Use By-law" History

- Document created by Chloe Senior (csenior@oxfordcounty.ca) 2024-01-24 - 3:26:04 PM GMT- IP address: 23.174.96.6
- Document emailed to mryan@oxfordcounty.ca for signature 2024-01-24 - 3:26:42 PM GMT
- Email viewed by mryan@oxfordcounty.ca 2024-01-24 - 3:27:24 PM GMT- IP address: 104.28.133.18
- Signer mryan@oxfordcounty.ca entered name at signing as Marcus Ryan 2024-01-24 - 5:22:30 PM GMT- IP address: 23.174.96.7
- Document e-signed by Marcus Ryan (mryan@oxfordcounty.ca) Signature Date: 2024-01-24 - 5:22:32 PM GMT - Time Source: server- IP address: 23.174.96.7
- Document emailed to Chloe Senior (csenior@oxfordcounty.ca) for signature 2024-01-24 - 5:22:37 PM GMT
- Email viewed by Chloe Senior (csenior@oxfordcounty.ca) 2024-01-24 - 6:04:53 PM GMT- IP address: 99.226.147.14
- Document e-signed by Chloe Senior (csenior@oxfordcounty.ca) Signature Date: 2024-01-24 - 6:05:06 PM GMT - Time Source: server- IP address: 99.226.147.14

```
Agreement completed.
2024-01-24 - 6:05:06 PM GMT
```